



Objection Number 30

Mrs V D Burnett

6 pages

RATHBURNIEESTATENATURE REFUGE

1166 MT.STANLEY TOAD LINVILLE. 0. 4306 Upper Brisbane River

3rd August, 20

Mr. Ed Killesteyn, Ms Anne Bright, Mr. Chris Pobson, Mr.Glen Poole

)Redistribution)Committee for Queesland, 488 Tueen Street, BRISBANE. Q. 4000.

RECEIVED - 7 AUG 2009 REDISTRIBUTION QUEENSLAND

Dear Committee Members,

SUBMISSION

51 PROPOSED REDISTRIBUTIO OF FEDERAL ELECTORAL BOUNDARIES FOR QUEENSLAND.

Unfortunately I was in hospital when Notices inviting suggestions and cmments were advertised in March, 2009; but I was most surprised that the Assistant Director-General of the Department of Environment & Resource. Management (C.Robson) and the Auditor-General, Queensland, (G.Poole) had ignored my SUBMISSION OF 7/11/2008 to the Department of Infrastructure & Planning on DRAFT RURAL FUTURES STRATEGY - S.E.QUEENSLAND and my SUBMISSION 2145 to the DRAFT SOUTH EAST QUEENSLAND REGIONAL PLAN 2009/31 both of which were forwarded to the relevant Planning Officers from the Premier's: Department to whom I initially had written.

In those Submissions I pointed out that with a little 'tweaking' the boundaries of the five Regional Councils could be re-surveyed by laser along CATCHMENT BOUNDARIES and not remain with the 100-year old visual survey lines delineated by necessity by old survey methods.

I also pointed out that the SOUTH-east OUEENSLAND PLAN did not extend to the natural Escarpment boundary of the Great Divide (see attached Figure 9) - a biological fact that "flowing water respects neither the laws of man nor the rights of individuals;" and catchments are natural dividing the control of the cont divisions between communities here and throughout the world.

In addition I pointed to the Committee that the Somerset ** Regional Council should hold responsibility for the TOTAL CATCIMENT OF THE UPPER BRISHANE /STANLEY PIVER FLOWING INTO Brisbane's water supply - the Wivenhoe Dam -with emphasis on noxious weed chemical control to prevent contamination before the problem escalates to a point requiring massive chemical control.

The logic of including the lower reaches of the Lockyer ** Creek (which enters the River below Wivenhoe Dam is equally incomprehensible; and the whole watershed (catchment) of Lockyer Creek with its rapidly developing sattelite towns should remain under the jurisdiction of the Lockyer Regional Council.

Tweaking the boundaries of the amalgamated Regional Councils (a) before the next Local Government elections and (b) before your proposed electoral boundary redistribution would surely offer the best opportunity to avoid environmental and economic damage in the future?

As an "Elder" aged 82, resident in Brisbane for the first 25 years of my life, working with C.S.I.R.O. Division of Plant Industry until my parriage in 1952 to a beed cattle/grass farmer on the upper Brisbane River, and having been fortunate to travel world-wide with Angus World Forums, International Park Tours and independly with my late Husband, I am loathe to see decisions which will reflect on this State for decades to come.

I urge you Committee Members topause and reconsider at this early stage of your redistribution.

Yours truly,

(Mrs.)V.D.BURNETT.

TRUSTEE - ESTATE G.C.BURNETT (DECD.)

15

DFA Regional Plan. DEQ. Submission 2145.

Figure 9. South East Queensland water catchments

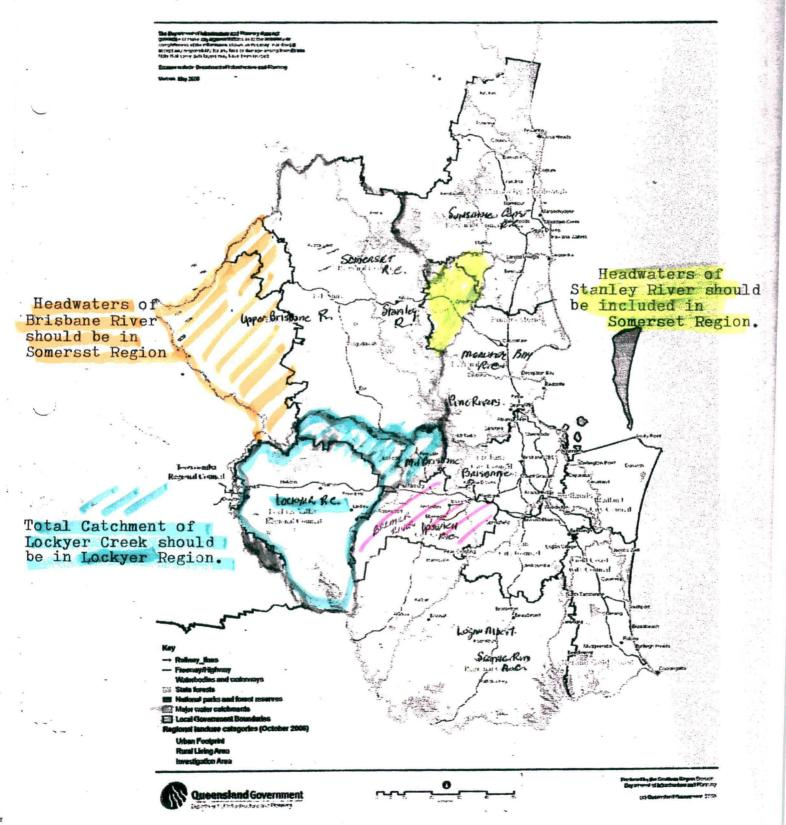
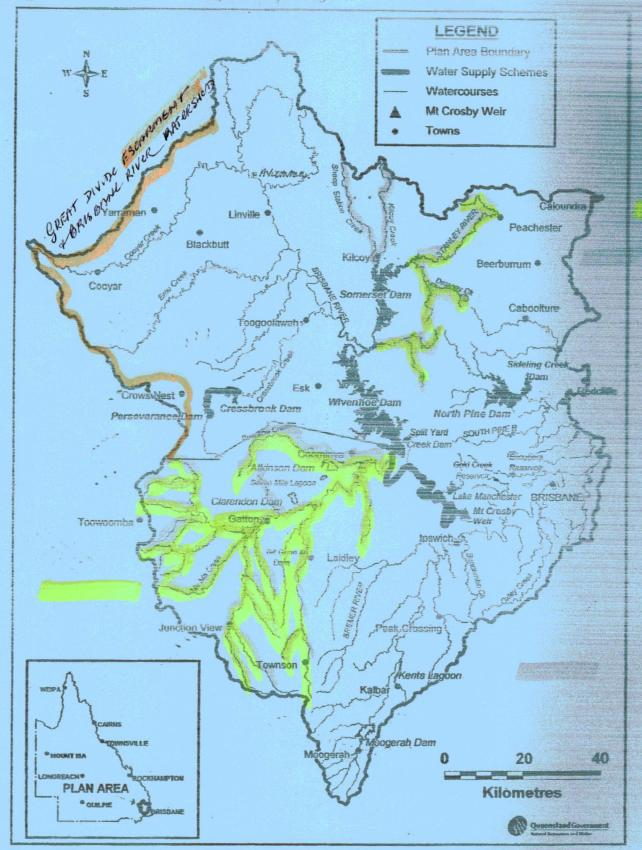


Figure 1: Moreton draft resource operations planning area



determine the suitability and timing of development.

Economic growth and employment

Ipswich has significant potential for economic growth and job creation.

The ipswich CBD is the region's principal regional activity centre, supporting government, commercial and cultural activities as well as a range of housing types.

Springfield will continue to generate jobs in specialised areas such as the university and in commercial activities and government services. When developed, Ripley will provide a variety of retail and commercial activities.

Ipswich contains significant employment and industry areas which will continue to develop to support regional employment growth. These areas include Swanbank, New Chum, Wulkuraka and the RAAF Base at Amberley.

The regional plan identifies
Ebenezer as an area which may
accommodate a range of
manufacturing and logistics
activities. Ebenezer could support
significant economic and job
growth over the longer term.

Infrastructure

Timely infrastructure provision will be essential to support the continued residential and economic development of Ipswich.

More detailed studies are required to determine long-term infrastructure requirements and identify and protect corridors for future services.

Ken

- Urban Footprint additions
- Urban Footprint deletions
- Regional Landscape and Rural Production Area Urban Footprint
- Rural Living Area

Current priorities include upgrading existing roads, improving public transport and new and expanded education and health facilities.

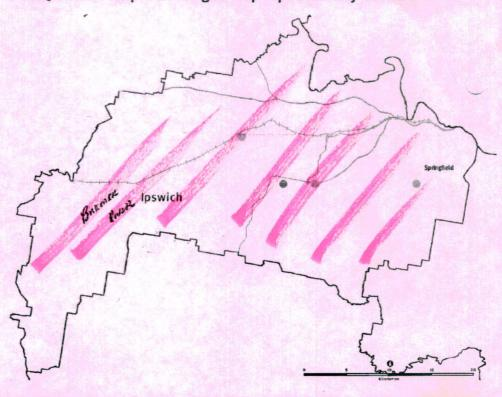
Key changes

Small areas of Redbank Plains and Walloon have been moved from the RLRPA to the Hibertranspoor for allow future residential development.
 Jurga is now an identification from Area and will provide longer form enterprise development in the partial.

Areas of housing and employment growth

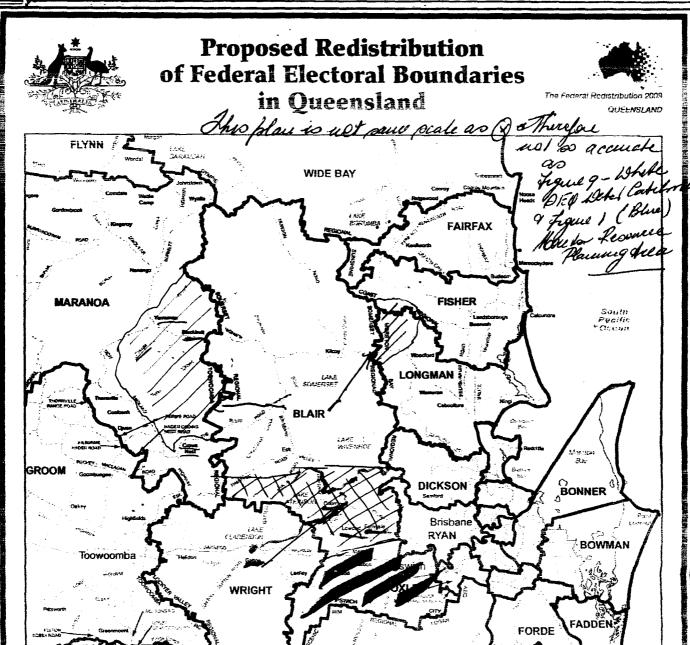
Booval,
, Ebenezer

SEQ Urban Footprint changes map-Ipswich City Council



Department of Infrastructure and Planning
PO Box 15009 City East QLD 4002 Australia

tel +61 / 3237 1809 18X +01 / 3235 4303



MAP SHOWING THE PROPOSED BOUNDARIES IN YOUR LOCAL AREA

The Redistribution Committee for Queensland has made a proposed redistribution of federal electoral boundaries in Queensland.

Members of the public and organisations are invited to inspect the suggestions and comments on those suggestions lodged with the Redistribution Committee for Queensland, along with the report of the Redistribution Committee which contains reasons for the proposed redistribution and detailed maps showing the names and boundaries of each proposed electoral division.

What is a redistribution?

A redistribution is a redrawing of electoral boundaries to ensure that, as far as practicable, there are the same number of electors in each division within a state or territory. In making the proposed redistribution, the Redistribution Committee takes into account community of interests, communication and transport links, physical features, and the current boundaries.

Why is a redistribution being conducted?

A redistribution of federal electoral boundaries in Queensland is required due to the change of entitlement to the number of members in the House of Representatives from 29 to 30. In accordance with section 59 of the Commonwealth Electoral Act 1918 (the Electoral Act) the Electoral Commission therefore directed that a redistribution commence on 19 February 2009.

What has happened so far?

A Redistribution Committee was appointed on 21 April 2009. Notices inviting suggestions and comments were placed in the Commonwealth Gazette on 25 March 2009 and in *The Courier-Mail* and *The Sunday Mail* newspapers on 28 and 29 March 2009 respectively. 26 suggestions and 47 comments on the suggestions were received and considered by the Redistribution Committee.